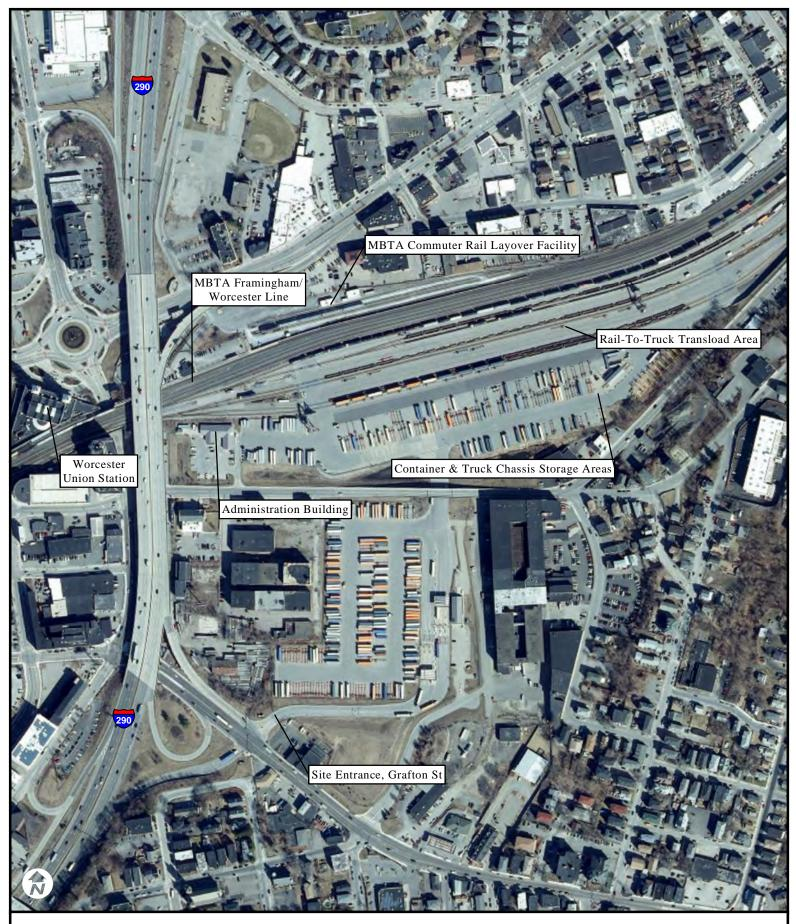


Produced by the Transportation Staff at Central Massachusetts Regional Planning Commission. 1 Mercantile Street, Suite 520, Worcester, MA 01608

K:\3.7 Freight Planning\2016 - 2017 Freight Progress Report ew arials

## WESTBOROUGH CSX TRANSPORTATION INTERMODAL YARD AERIAL VIEW WITH MAJOR FEATURES FIGURE 2





Produced by the Transportation Staff at Central Massachusetts Regional Planning Commission. 1 Mercantile Street, Suite 520, Worcester, MA 01608

K:\3.7 Freight Planning\2016 - 2017 Freight Progress Report ew arials

EAST WORCESTER CSX TRANSPORTATION INTERMODAL YARD AERIAL VIEW WITH MAJOR FEATURES FIGURE 3





Produced by the Transportation Staff at Central Massachusetts Regional Planning Commission. 1 Mercantile Street, Suite 520, Worcester, MA 01608 <sup>only.</sup> NEW ENGLAND AUTOMOTIVE GATEWAY INTERMODAL FACILITY SERVED BY CSX TRANSPORTATION AND EAST BROOKFIELD & SPENCER RAILROAD AERIAL VIEW WITH MAJOR FEATURES FIGURE 4



K:\3.7 Freight Planning\2016 - 2017 Freight Progress Report ew arials



Produced by the Transportation Staff at Central Massachusetts Regional Planning Commission. 1 Mercantile Street, Suite 520, Worcester, MA 01608

K:\3.7 Freight Planning\2016 - 2017 Freight Progress Report ew arials

## GRAFTON & UPTON RAILROAD tion. WEST UPTON INTERMODAL FACILITY REVITALIZATION AERIAL VIEW WITH MAJOR FEATURES FIGURE 5





Produced by the Transportation Staff at Central Massachusetts Regional Planning Commission. 1 Mercantile Street, Suite 520, Worcester, MA 01608

K:\3.7 Freight Planning\2016 - 2017 Freight Progress Report ew arials GRAFTON & UPTON RAILROAD NORTH GRAFTON INTERMODAL FACILITY AERIAL VIEW WITH MAJOR FEATURES FIGURE 6

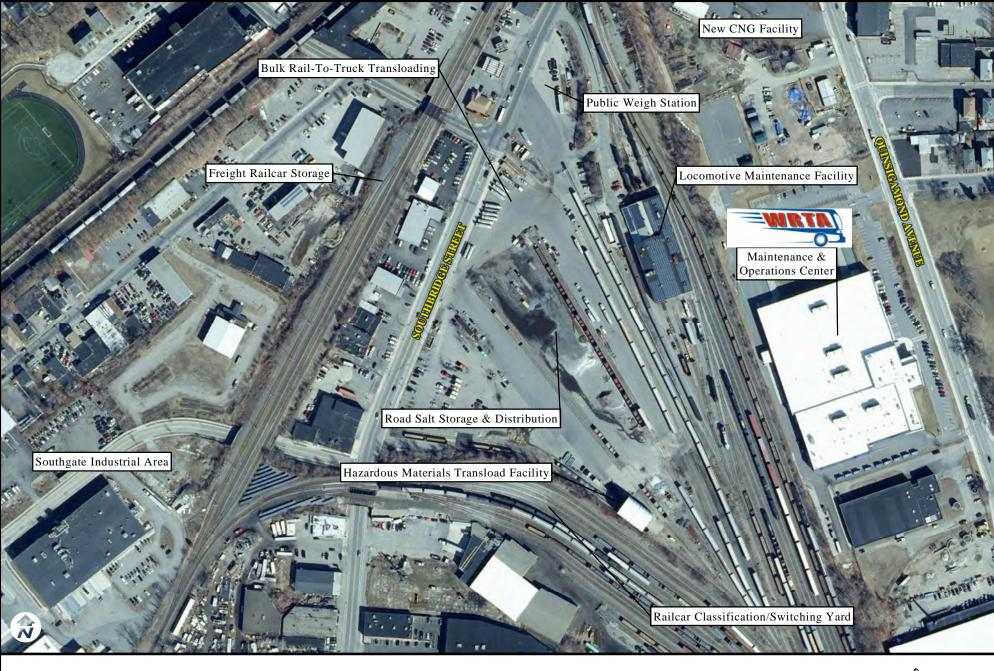




Produced by the Transportation Staff at Central Massachusetts Regional Planning Commission. 1 Mercantile Street, Suite 520, Worcester, MA 01608

K:\3.7 Freight Planning \2016 - 2017 Freight Progress Report ew arials GRAFTON & UPTON RAILROAD HOPEDALE INTERMODAL FACILITY AERIAL VIEW WITH MAJOR FEATURES FIGURE 7

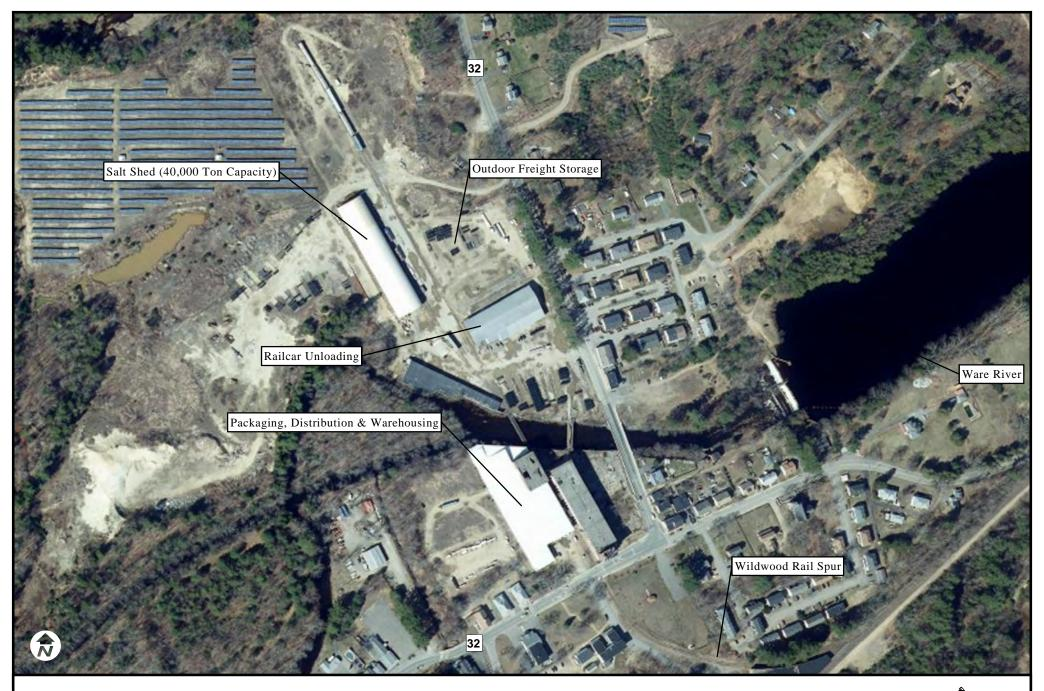




Produced by the Transportation Staff at Central Massachusetts Regional Planning Commission. 1 Mercantile Street, Suite 520, Worcester, MA 01608

K:\3.7 Freight Planning \2016 - 2017 Freight Progress Report ew arials WORCESTER G&W INC. PROVIDENCE & WORCESTER RAILROAD YARD & INTERMODAL FACILITY AERIAL VIEW WITH MAJOR FEATURES FIGURE 8





Produced by the Transportation Staff at Central Massachusetts Regional Planning Commission. 1 Mercantile Street, Suite 520, Worcester, MA 01608

K:\3.7 Freight Planning\2016 - 2017 Freight Progress Report

WILDWOOD RELOAD INTERMODAL FACILITY SERVED BY MASS CENTRAL RAILROAD AERIAL VIEW WITH MAJOR FEATURES FIGURE 9





Produced by the Transportation Staff at Central Massachusetts Regional Planning Commission. 1 Mercantile Street, Suite 520, Worcester, MA 01608

K:\3.7 Freight Planning\2016 - 2017 Freight Progress Report ew arials

**AERIAL VIEW WITH MAJOR FEATURES FIGURE 10** 





Produced by the Transportation Staff at Central Massachusetts Regional Planning Commission. 1 Mercantile Street, Suite 520, Worcester, MA 01608

K:\3.7 Freight Planning\2016 - 2017 Freight Progress Report ew arials

WORCESTER REGIONAL AIRPORT PASSENGER TERMINAL FACILITY AND AIRCRAFT SUPPORT SERVICES AERIAL VIEW WITH MAJOR FEATURES FIGURE 11

